# Discussion Of Unnamed Tributary To Neshaminy Creek

At The Estates At Doylestown

Doylestown Township, Bucks County, PA

Dowlestown Township, Bucks County, PA

Prepared By:

Kevin Munley – Watershed Manager

Allen Whitehead – Water Pollution Biologist

With Assistance From

David Burke – Watershed Manager


Edward Filip – Water Pollution Biologist

PA Department of Environmental Protection

Southeast Regional Office – Norristown, PA

# **Discussion Topics And Sequence**


- 1. Historical overview of Area & UNT Stream Showing Changes Since 1965
- 2. Current Conditions of Watershed
- 3. Current Physical Characteristics of UNT Stream Between Kelly Road & Almshouse Road
- 4. Possible Solutions
- 5. Discussion, Questions & Answers





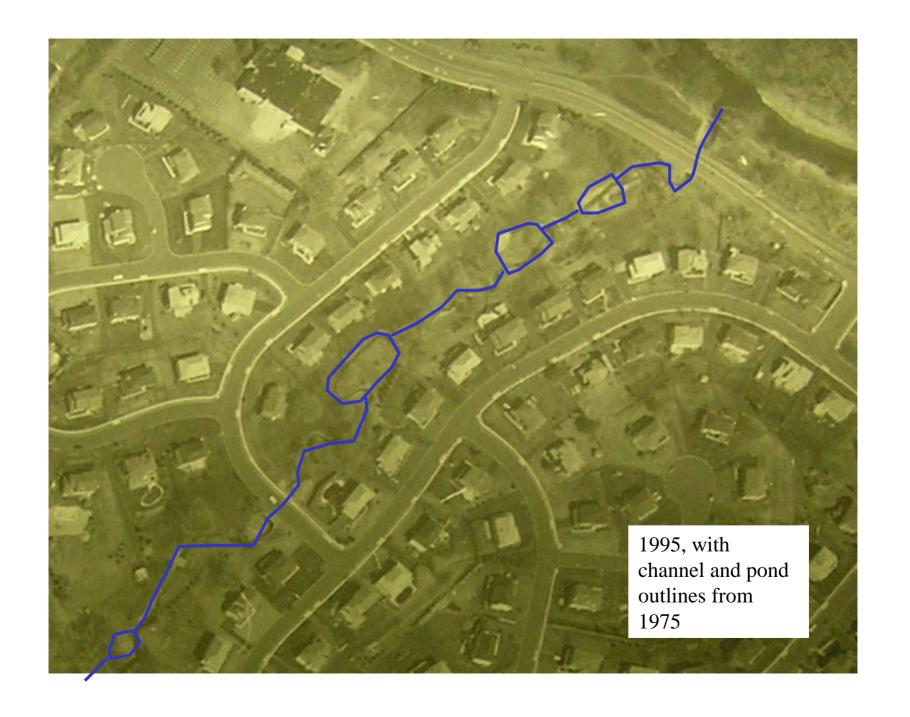












# Stormwater Sources in Watershed

Estates at Doylestown

•Streets, driveways, roof drains, yards

Doylestown Pointe, Holberts, Luigis

Neshaminy Manor, Commercial/Retail Complex along

Kelly Road

Warrington Quarry

**Stuckert Road Subdivisions** 

- Deer Path
- •Forest Glen

Victorian Village, Warrington Greene

Forest Ridge

Warrington Ridge

# Other Stormwater Sources

Route 611 between Bristol Road & Almshouse Road Bristol Road

Other local Roads, Parking lots, Commercial/Retail locations etc.

#### Warrington Greene Detention Basin Outlet Structure

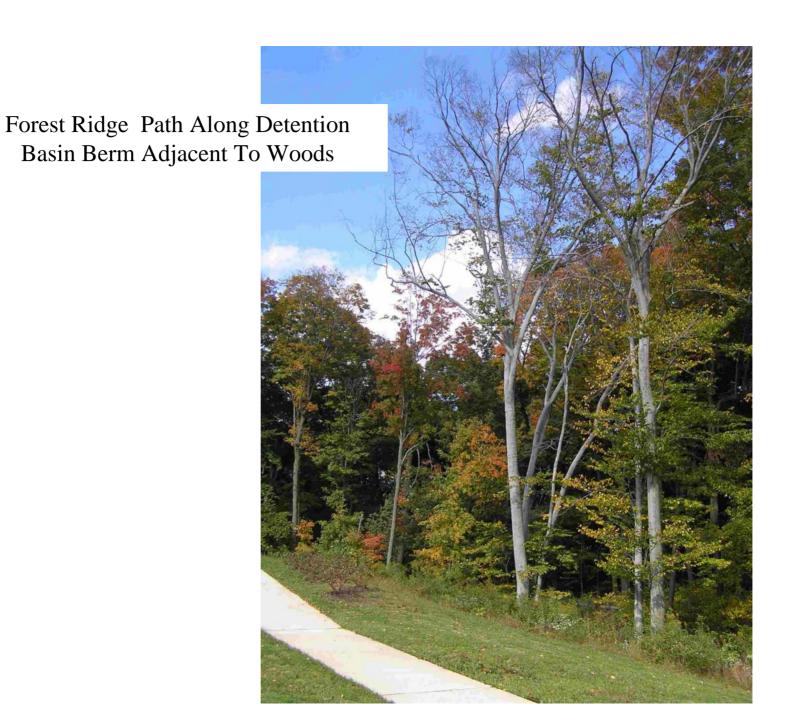


#### Warrington Greene Detention Basin Outlet Structure



# Forest Ridge Detention Basin Outlet Structure





UNT Stream Beyond Detention Basin Berm Near Forest Ridge



UNT Stream Beyond Detention Basin Berm Near Forest Ridge



#### UNT Just downstream of Forest Ridge



#### UNT Just downstream of Forest Ridge




# UNT Just downstream of Forest Ridge



#### Uprooted Tree At Forest Ridge Detention Basin Outlet





# Mature Hardwood Forest Area – Warrington Quarry Property

